

## PLANNING COMMITTEE ADDENDUM Presentation I

2.00PM, WEDNESDAY, 9 MARCH 2022 COUNCIL CHAMBER, HOVE TOWN HALL

Agendas and minutes are published on the council's website <a href="www.brighton-hove.gov.uk">www.brighton-hove.gov.uk</a>. Agendas are available to view five working days prior to the meeting date.

Electronic agendas can also be accessed through our meetings app available through ModernGov: iOS/Windows/Android

This agenda and all accompanying reports are printed on recycled paper

#### **ADDENDUM**

ITEM		Page No.
1	BH2021/04244 - The Rottingdean Lounge and Bar, 89 High Street, Rottingdean, Brighton - Full Planning	1 - 18

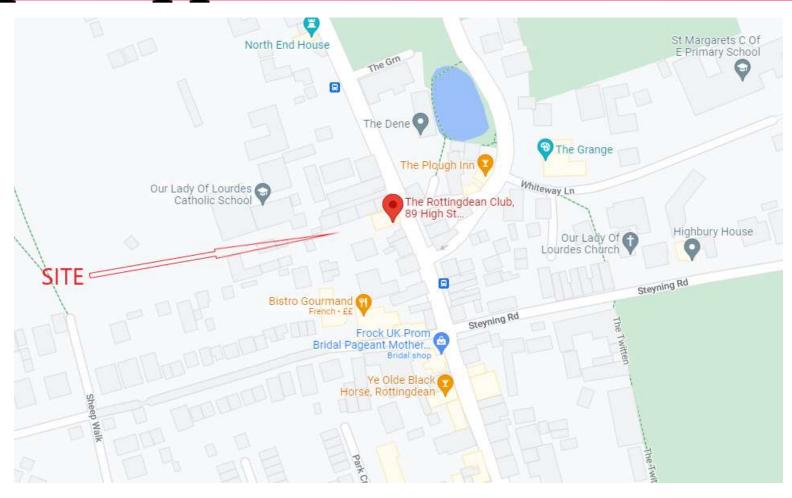
### The Rottingdean Lounge And Bar, 89 High Street BH2021/04244



#### **Application Description**

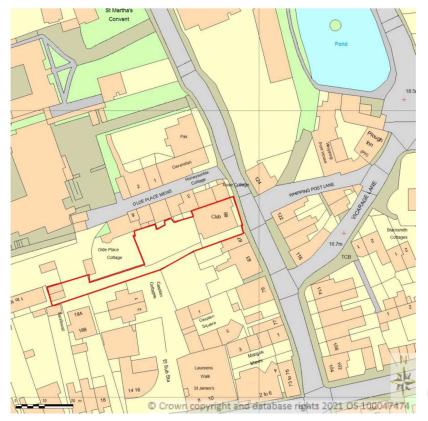
- Installation of raised decking to rear (Part retrospective).
- The decking and fencing has already been installed.
- The application is Part Retrospective as the fencing surrounding part of the decking is to be removed.

#### Map of application site





#### **Existing Location Plan**







4

### Aerial photo(s) of site





#### 3D Aerial photo of site





#### Front elevation of site





#### North and West Garden views with rear decking.







#### Rear and side decking







#### South view with side decking





Brighton & Hove City Council

#### Fencing to be removed







### Rear of fencing





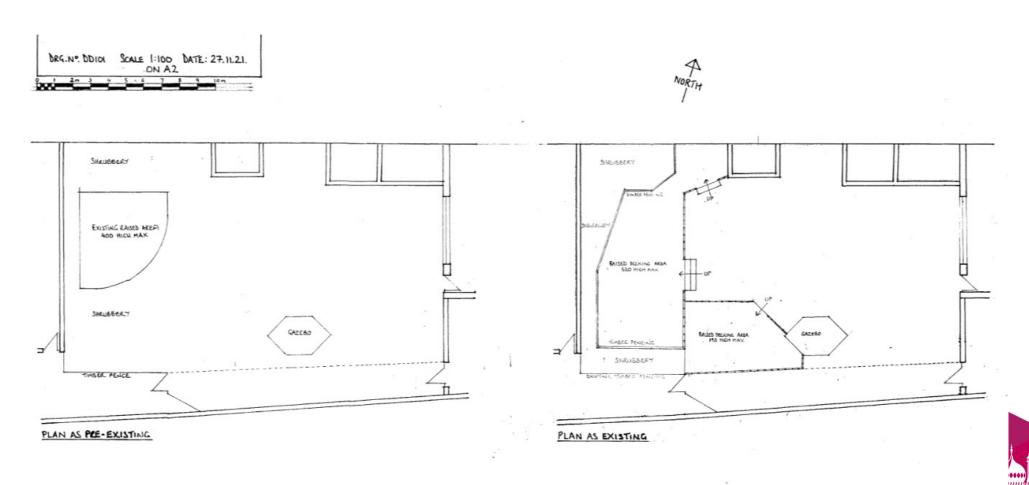
#### Pre existing Photos of site





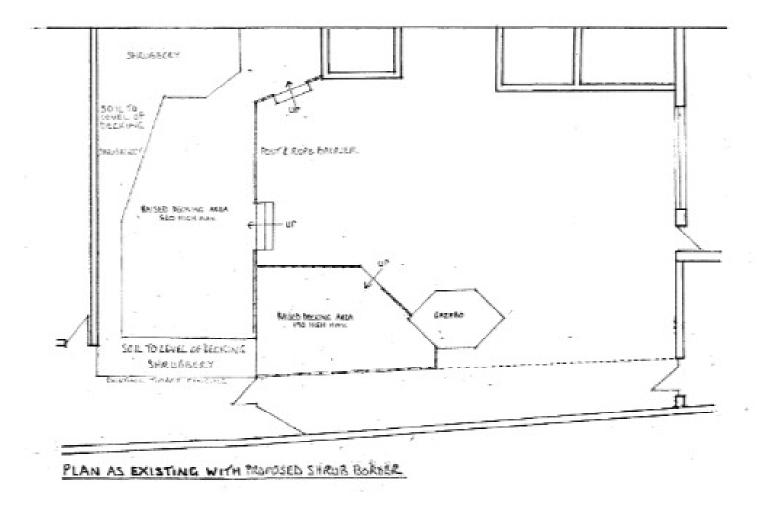


#### **Pre Existing and Existing Plan**



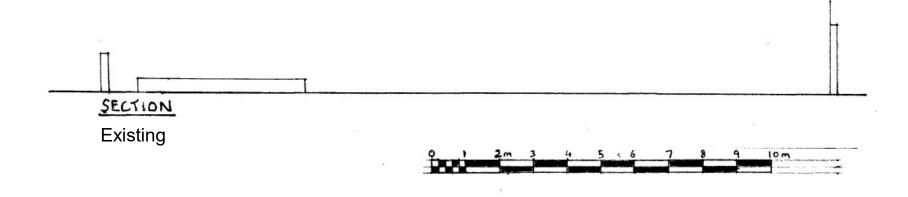
Brighton & Hove City Council

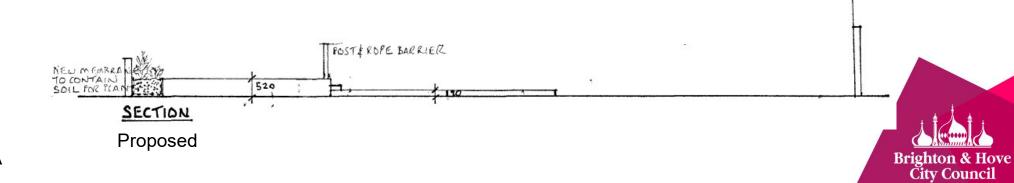
#### **Proposed Plan**





#### **Proposed Section**





0

**DD101A** 

# **Key Considerations in the Application**

- Design and appearance
- Impact on heritage assets
- Impact on neighbouring amenity



#### **Conclusion and Planning Balance**

- Considered acceptable design with removal of fencing
- Impact on heritage assets limited as to rear, small scale and not attached to buildings
- Impact on amenity comparable to pre existing situation.
- No change in use of land

